## AQUACULTURE AND FORESHORE LICENCE APPLICATION FORM, for purposes of FISHERIES (AMENDMENT) ACT, 1997 and FORESHORE ACT, 1933

NB: The accompanying Guidance Notes should be

read before completing this form.

For Office Use

Application Ref. No.

Note: Details provided in Parts 1 and 2 will be made available for public inspection. Details provided in Date of Receipt (Dept. Stamp): Parts 3 and 4 and any other information supplied 17 NOV 2013 will not be released except as may be required by law, including the Freedom of Information Act 1997 as amended. USE BLOCK CAPITALS IN BLACK INK PLEASE Type of Applicant (tick one) Sole Trader Partnership Company Co-Operative Other Please specify-PART 1: PRELIMINARY DETAILS O'Sullivon Applicant's Name(s) Comore lower, Address: 6. Kerry Address: Cromone Killorgh 3. Address: Address:

Contact in case of enquiries (if different from above)							
	Contact Name						
100000000000000000000000000000000000000	ion Name (if						
applicable							
Address	1						
	NA !						
	ran.						
PART 1: PRELIMINARY DETAILS							
	APPLICATION – please indicate recation Form is valid for each type of	elevant type of application application - See Guidance Note 3.1					
(i) Aquacı	(i) Aquaculture Licence						
(ii) Trial L	icence						
	ore Licence, if Marine Based						
(iv) Review	v of Aquaculture Licence						
(v) Renew	(v) Renewal of Aquaculture Licence						
TYPE OF AQUACULTURE  See Guidance Note 3.2  Indicate the relevant type of application with a tick.							
		120 2 2000000 0000 00 800 0000					
		120 2 2000000 0000 00 800 0000					
Indicate t	he relevant type of application with	120 2 2000000 0000 00 800 000					
Indicate t	he relevant type of application with	a tick.					
Indicate t	he relevant type of application with MARINE-BASED Finfish	Go to Parts 2.1 and 2.1A					
Indicate t	he relevant type of application with MARINE-BASED Finfish Shellfish Subtidal	Go to Parts 2.1 and 2.1A Go to Parts 2.2 and 2.2A					
Indicate (	he relevant type of application with MARINE-BASED  Finfish Shellfish Subtidal Intertidal  Seaweed/Aquatic Plants/Aquatic Fish Food	Go to Parts 2.1 and 2.1A Go to Parts 2.2 and 2.2A Go to Parts 2.2 and 2.2A					
Indicate t	he relevant type of application with MARINE-BASED Finfish Shellfish Subtidal Intertidal Seaweed/Aquatic Plants/Aquatic	Go to Parts 2.1 and 2.1A Go to Parts 2.2 and 2.2A Go to Parts 2.2 and 2.2A					
Indicate (	he relevant type of application with MARINE-BASED  Finfish Shellfish Subtidal Intertidal  Seaweed/Aquatic Plants/Aquatic Fish Food	Go to Parts 2.1 and 2.1A Go to Parts 2.2 and 2.2A Go to Parts 2.2 and 2.2A					
Indicate (	he relevant type of application with MARINE-BASED Finfish Shellfish Subtidal Intertidal Seaweed/Aquatic Plants/Aquatic Fish Food  LAND-BASED Finfish Shellfish	Go to Parts 2.1 and 2.1A Go to Parts 2.2 and 2.2A Go to Parts 2.2 and 2.2A Go to Parts 2.3 and 2.3A Go to Parts 2.3 and 2.3A					

## 2.2 MARINE-BASED SHELLFISH AQUACULTURE When filling out this section refer also to 2.2A and Guidance Note 3.3 for information on Conditions and Documents required with this application type Proposed Site Location (i) (ii) County: (iii) OS Map No: Co-ordinates of Site: (please specify coordinate reference system used e.g. Irish Grid (iv) (IG) or Irish Transverse Mercator (ITM) or Latitude/Longitude [in which case specify whether ETRS89 or WG84 etc.] ablached co-ordinate Size of Site (hectares): (v) (vi) Species (common and scientific name) and whether native or non-native species: (see Guidance Notes 3.3.1) (vii) Whether production will be sub-tidal or inter-tidal? (viii) Please supply details of (a) source of seed e.g. wild hatchery and location and (b) means of collection and introduction to culture., from trance Hatchery seed and NB Importation of seed into the State or movement of seed within the State requires notification to the Marine Institute as per the Fish Health Authorisation Regulations - See Guidance Notes Section 6 (ix) Method of culture (rope, trestles – intensive; bottom – extensive; other) Bag + trestles (x) Proposed number of lines/ropes/trestles as per site layout drawing (xi) Proposed Production Tonnage: Year I Year 2 Year 3 Year 4 Year 5 0 (xii) (a) Please outline the reasons for site selection:

900d

(b) If using trestles please outline the physical characteristics of the site which make it suital using trestles  Hand Sandbank Suitable for	ole for
Tresder	
(xiii) Is it intended that the product is for direct human consumption or half grown? Please s  Full grown Market Size for  human consumption	
(xiv) How will the visual impact issues of the flotation devices for the proposed application addressed?	be
(xv) Is the site located in Designated Shellfish Waters Area? (Refer to Guidance Note 3.3.2) Yes No	
If yes give details.  Cromone Castlonaire Designated	
If no outline the reasons why you believe the site suitable for the proposed aquaculture, notwithstanding its location outside Designated Shellfish Waters Area?	
(xvi) Has the area been classified under Food Safety Legislation? (For Bivalve Molluscs) V the current classification of the area for the proposed species applied for?  Yes B Class	/hat is
(xvii) Is the site located in/adjacent to a sensitive area e.g. SPA (Special Protection Area) or (Special Area of Conservation) i.e. a Natura 2000 site? (Refer to Guidance Note 3.3.1- Naturalsites)	
(xviii) Are there known sources of pollution in the vicinity e.g. sewage outfall?  Yes If yes please give full details.	 (No)
(xix) Methods used to harvest the shellfish and details of any subsequent processing of shellfish	
Bags brought ashore	
(xx) Describe any proposed purification facilities to be used:	

xxi) What are the	nain predators of the species to be cultivated?
	None
(xxii) Describe the	nethod(s) which will be used to control them
	nla

## 2.2A DOCUMENTATION REQUIRED FOR MARINE-BASED SHELLFISH AQUACULTURE

(to be included separately with a Licence Application for a new site or for a renewal or review of an existing Licence)

- An appropriate Ordnance Survey Map (recommendation is a map to the Scale of 1:10,000/1:10,560, i.e. equivalent to a six inch map). Note: The proposed access route to the site from the public road across tidal foreshore must also be shown on the map.
- Scale drawing of the structures to be used and the layout of the farm.
   The proposed site drawings must illustrate all site structures above and below the water including mooring blocks. (recommended scales normally 1:100 for structures and 1:200 for layout) (See Guidance Note 3.3.2)

£95-23

3. The prescribed application fee (See Guidance Note Section 4)

nla

4. If the applicant is a limited Company within the meaning of the Companies Act 1963. as amended, the Certificate of Incorporation and Memorandum and Articles of Association

5. If the applicant is a Co-operative, the Certificate of Incorporation and Rules of the Co-operative Society

6. Environmental Impact Statement (if required) in certain cases- See Guidance Notes Section 3.3.1

↑ 7. Alien Species dossier (where required) – See Guidance Notes Section 3.3.1

NOW COMPLETE PARTS 2.6, 3, 4 AND 5 PLEASE

2.6 Employment, Qualifications, Experience, etc TO BE FILLED IN BY ALL AQUACULTURE APPLICANTS							
(i) Please provide details of experience/qualifications of the applicant and any key personnel which are relevant to the aquaculture now proposed:							
Patrick and Joseph have been working in the local aquaculture + fishing sector in cromone for approx							
in the local agraculture + fishing							
sector in cromone for approx							
15yrs							
Qualifications include seasuround radio fre fighting + First Aid							
fre fighting + First Aid							
<ul> <li>(ii) If a new application please provide details of projected employment creation during first four years of the proposed aquaculture project:</li> <li>(iii) In the case of a renewal please provide current and future details:</li> </ul>							
(iii)							
N-2 N-1'-+							
New Application							
FULLTIME JOBS    Year 1:   2   Year 3:   2   Year 4:   2							
PART TIME JOBS           Year 1:         Year 2:         Year 3:         Year 4:							

## PART 5: DECLARATION AND SIGNING

NB: Refer to Guidance Note Section 3.5 and Section 4 - Guidance on Declaration and Signing and Annual Aquaculture and Foreshore Licence Fees

ana Annual Aquaculture and Foreshore Licence Fees						
If this is a renewal/review have you met all licence conditions of the existing aquaculture licence? If applicable, explain why you have not complied with all conditions:						
I/We hereby declare the information provided in Parts 1, 2, 3 and 4 above to be true to the best of my/our knowledge. I/We enclose an application fee* of $\epsilon$ 95.23, with this application.						
Signature(s) of Applicant(s): (Please state capacity of persons signing on behalf of a Company/Co-op)	atrick To Sullivan					
Date: O	7-10-2014					
NB All persons named on this licence application must sign and date this application form.  Only the existing licence holder(s) can apply for the renewal/review of an Aquaculture Licence.						
*Preferred method of payment is by cheque or bank draft. The fee should be made payable to the Department of Agriculture, Food and the Marine.						
Refer to Guidance Note Section 4 - Guidance on Aquaculture and Foreshore Licence Fees						
The application form should be forwarded, with the required documents and application fee, to:						
Aquaculture Licensing Aquaculture & Foreshore Management Division Department of Agriculture, Food and the Marine National Seafood Centre Clonakilty Co. Cork						

## 1 NO. SITE AT CASTLEMAINE HARBOUR CO.KERRY

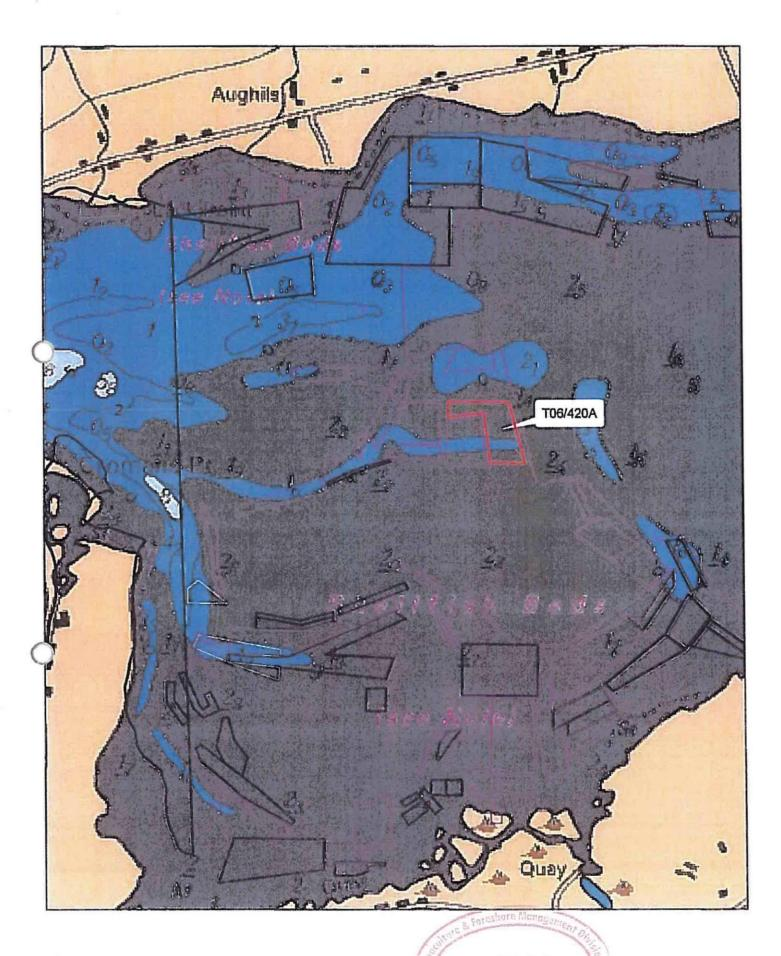
#### Co-ordinates & Area

## Site T06/420A (9.98 Ha)

The area seaward of the high water mark and enclosed by a line drawn from Irish National Grid Reference point

072600, 100500 to Irish National Grid Reference point 073000, 100500 to Irish National Grid Reference point 073110, 100100 to Irish National Grid Reference point 072880, 100100 to Irish National Grid Reference point 072840, 100430 to Irish National Grid Reference point 072600, 100400 to the first mentioned point.





Aqua Culture Sites

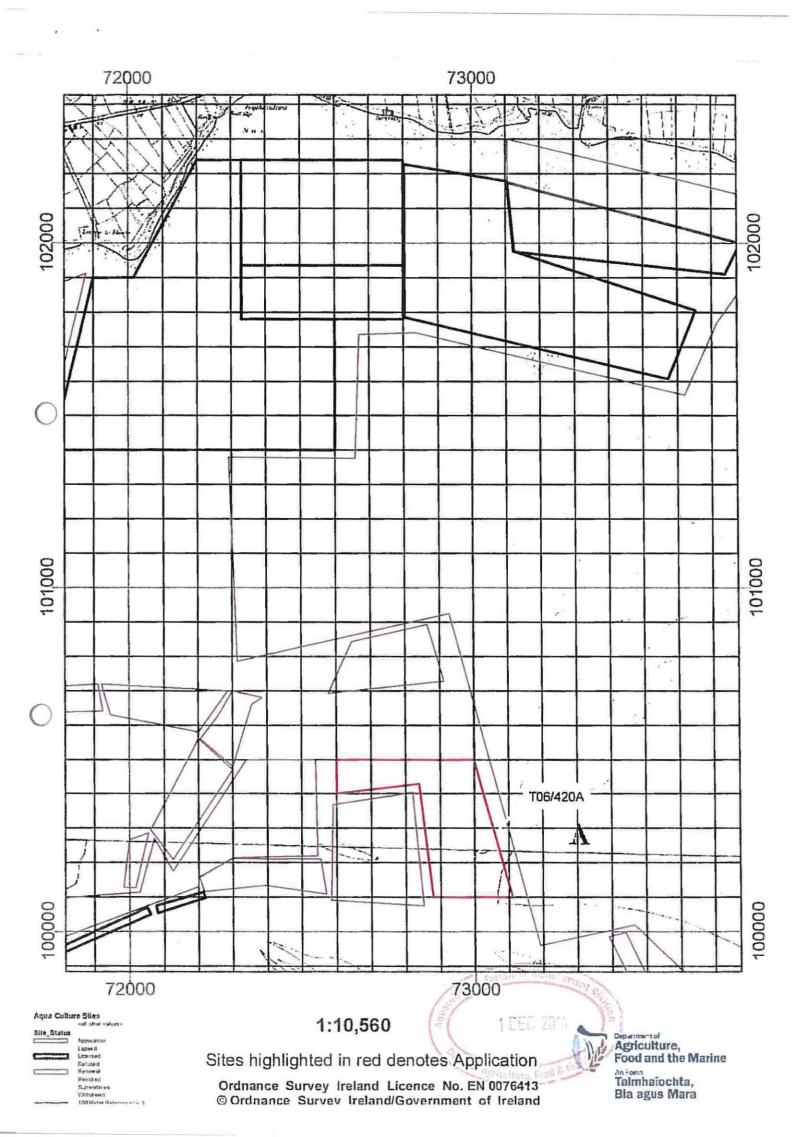
Site\_Status

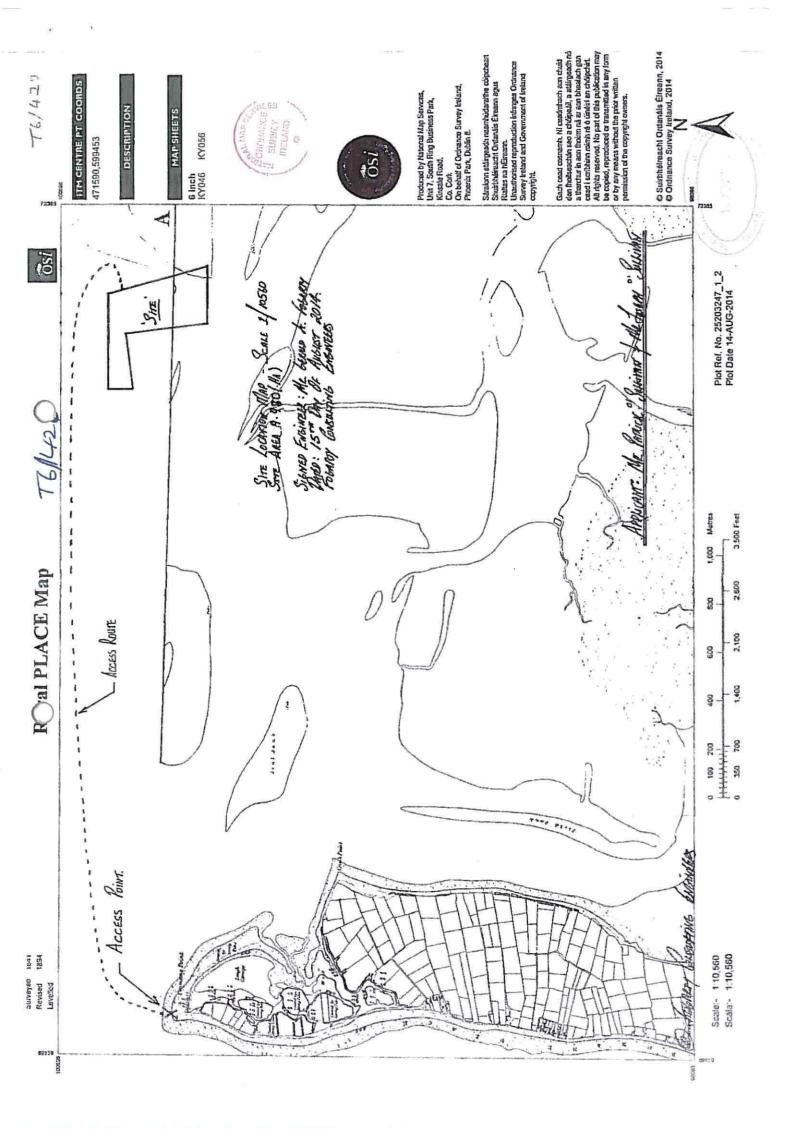
Application Lacra of Escars of Refuse of Revolved Superviews Volley away 1:24,000

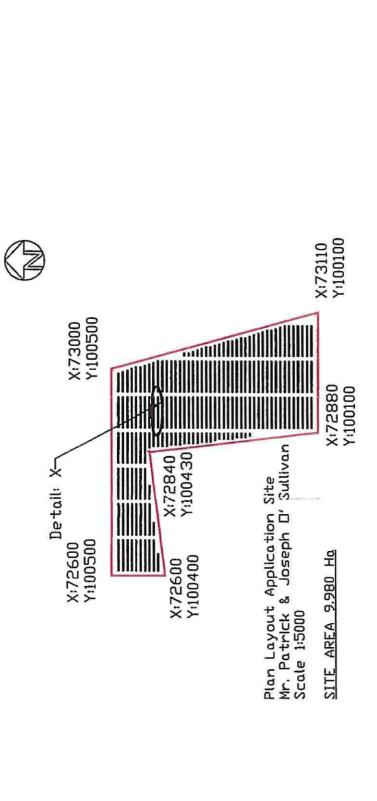
Sites highlighted in red denotes Application

Part of Admiralty Chart No 2789-1 Agriculture, Food S. Not to be used for Navigation

Agriculture,
Food and the Marine
Anionn
Talmhaíochta,
Bla agus Mara

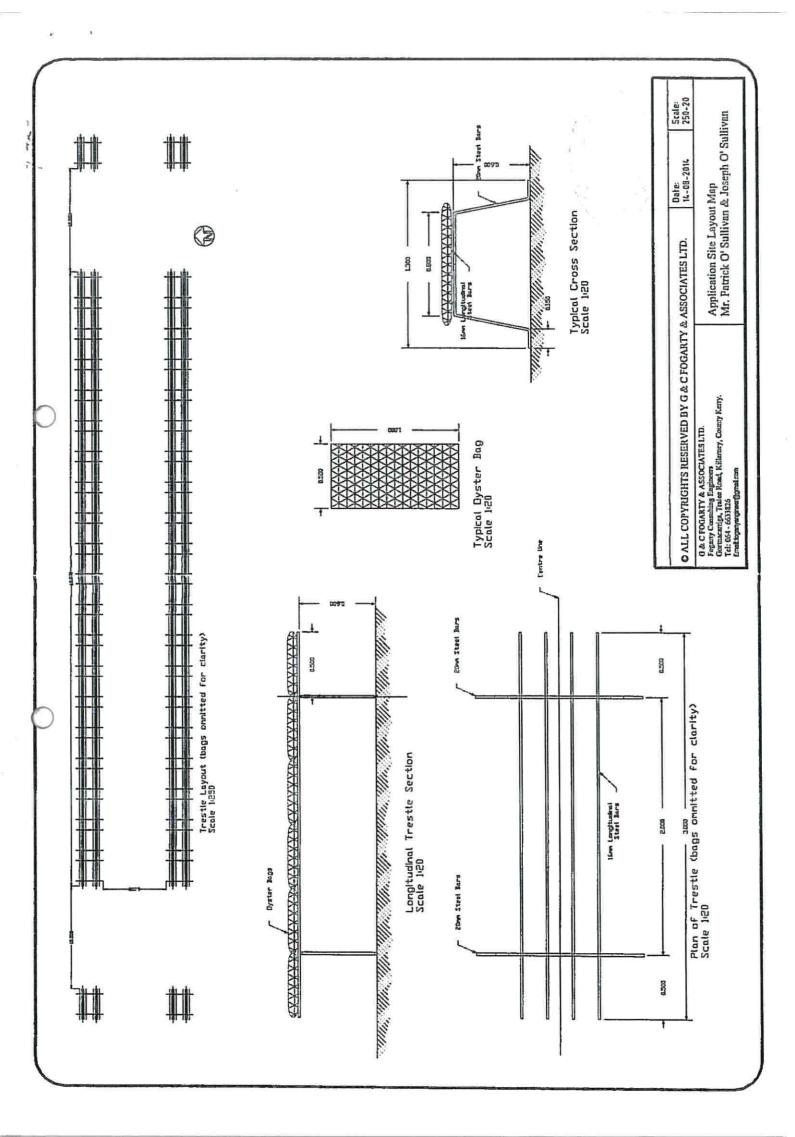






Application Site Layout Map Mr. Patrick O' Sullivan & Joseph O' Sullivan Date: 14-08-2014 O ALL COPYRIGHTS RESERVED BY G & C FOGARTY & ASSOCIATES LTD. G & C FOGARTY & ASSOCIATES LTD.
Fogury Coconhing Engineers
Gentecenting, Trale Road, Killency, County Kerry,
Tel: 064 - 6631878
Ernel Engelynythere@grad.com

Scale: 5000



## Submission AGR 00585-18: recommendation to refuse Aquaculture and Foreshore Licences for one site T06/420A

TO:

Minister

STATUS: PURPOSE: Completed For Decision AUTHOR:

McDonald, Bernie

OWNER:

McDonald, Bernie REVIEWERS: OShea, Nicole

> Farrell, Brendan Quinlan, John Beamish, Cecil

DIVISION:

**Fisheries** 

**DECISION BY:** 

## Final comment

Minister determines that the application for Aquaculture and Foreshore Licences be refused for the reasons set out.

## Action required

Ministerial determination on Aquaculture/Foreshore Licensing Application (T06/420A).

## Executive summary

The Minister's determination is requested in relation to an application for an Aquaculture Licence from Patrick T. O'Sullivan and Joseph O'Sullivan, Cromane Lower, Killorglin, Co. Kerry.

The application is for the cultivation of pacific oysters using bags and trestles at a site T06/420A (9.98 ha) on the foreshore in Castlemaine Harbour, Co. Kerry.

A submission in respect of the application for the Foreshore Licence is also set out for the Minister's consideration.

It is recommended that the Minister determines that the application for Aquaculture and Foreshore Licences be refused for the reasons set out in the 'Detailed Information' section below (essentially, the risk of significant disturbance from the proposed aquaculture activities cannot be discounted. The proposed increase in the spatial area arising from the new licence applications would pose a risk of seston depletion and impact on the carrying capacity of the harbour. New oyster licence applications cannot be authorised as it is not possible to measure the magnitude of the impact of individual licences which could adversely affect the integrity of the Natura 2000 sites).

#### Detailed information

#### Recommendation to Refuse an Aquaculture Licence application (T06/420A)

#### **DECISION SOUGHT**

The Minister's determination is requested please in relation to an application for an Aquaculture Licence from Patrick T. O'Sullivan and Joseph O'Sullivan, Cromane Lower, Killorglin, Co. Kerry, for a site in Castlemaine Harbour, Co. Kerry.

Also attached is a submission in respect of the accompanying Foreshore Licence, for the Minister's consideration.

#### BACKGROUND

Marine aquaculture operations require separate Aquaculture and Foreshore Licences and Ministerial approval is required in respect of this submission (Aquaculture Submission), and the submission underneath (Foreshore Submission), which refer to the same site.

The Aquaculture Licence defines the activity that is permitted on a particular site and the Foreshore Licence allows for the occupation of that particular area of foreshore. The continuing validity of each licence is contingent on the other licence remaining in force.

#### APPLICATION FOR AN AQUACULTURE LICENCE

An application for an Aquaculture Licence has been received from the applicants referred to above (in conjunction with an application for a Foreshore Licence), for the cultivation of Pacific oysters using bags and trestles, in relation to a site on the foreshore in Castlemaine Harbour, Co. Kerry (ref. T06/420A - 9.98 hectares).

#### LEGISLATION

Section 7 of the Fisheries (Amendment) Act 1997 provides that the Licensing Authority (i.e. Minister, delegated officer or, on appeal, the Aquaculture Licence Appeals Board) may, if satisfied that it is in the public interest to do so, license a person to engage in aquaculture.

Article 6 (3) of the Habitats Directive provides that "Any plan or project not directly connected with or necessary to the management of the site but likely to have a significant effect thereon ... shall be subject to appropriate assessment of its implications for the site in view of the site's conservation objectives ... the competent national authorities shall agree to the plan or project only after having ascertained that it will not adversely affect the integrity of the site concerned ..."

#### CONSULTATION AND PUBLIC COMMENT

The application was sent to the Department's technical experts, statutory consultees and was also publicly advertised in a composite public notice covering both aquaculture and foreshore elements.

#### **Technical Consultation**

#### Marine Engineering Division (MED):

The site is located in Castlemaine Harbour, approximately 2.5 km east of Cromane Point, within the Shellfish Designated Waters, SI 268 of 2006 Cromane Co. Kerry, and within Castlemaine Harbour SAC and SPA. The site appears to be located outside the BIM unified Marking Scheme (SUMS).

The site is not in an area that is likely to be highly visible to many people. Population density in the area is low and trestles will only be visible at times of low tide. There are no features of high landscape or scenic value that will be impacted upon.

MED does not recommend licensing this site as the Department's Conclusion Statement, which has been informed by the Appropriate Assessments, has concluded that this new application should not be licensed.

Should the Minister decide to grant a licence for this site, the applicants should be requested to provide details of the proposed navigation markings.

#### Marine Survey Office (MSO):

MSO has no objection to this application from a navigational viewpoint provided the following conditions are complied with:

The applicants are required to apply to the Commissioners of Irish Lights for sanction to establish the following marks: four posts, projecting two meters above sea level at highest astronomical tide, with a topmark of a diagonal St. Andrews cross, painted yellow, and these should be erected at the four most extreme corners of the development.

## Sea Fisheries Protection Authority (SFPA):

The issuing of Aquaculture and Foreshore Licences in the area identified as T6/420A, for the cultivation of pacific oysters, would have no negative impact on local sea fishing operations.

#### Statutory Consultation

Regulation 10 of the Aquaculture (Licence Application) Regulations, 1998 requires certain statutory bodies to be notified of an Aquaculture Licence application.

Comments were received within the statutory consultation period from the following Statutory Bodies:

#### An Taisce:

An Taisce noted: "The Harbour is of major ecological importance, and contains a range of coastal habitats of excellent quality, including many that are listed on Annex I of the E.U. Habitats Directive. It is a very important site for passage and wintering waterfowl. There are a number of birds of international and national importance in this site."

On reviewing the documentation provided with the application, An Taisce submit, in agreement with the AA report conclusions, that the aquaculture licence application (Ref: T06/420A) should not proceed.

#### Marine Institute:

Site T06/420A is located within Castlemaine Harbour SAC (Site Code 000343) and the Castlemaine Harbour SPA (Site Code 004029). Marine Institute has noted the findings of the Appropriate Assessment reports, and the Department's Draft Appropriate Assessment Conclusion Statement, in regard to the impacts of the proposed aquaculture activity on the Conservation Objectives of the Castlemaine Harbour SAC and Castlemaine Harbour SPA. On the basis of the Appropriate Assessment Draft Conclusion Statement, the Marine Institute is of the view that an aquaculture licence at this site should not be granted.

#### Commissioner of Irish Lights:

Based on the information supplied CIL has reservations concerning the encroachment of this site onto a navigable channel. It is important that no navigable inter-tidal channels are impeded by trestles or bags.

#### **Public Consultation**

The application was publicly advertised using a composite public notice covering both aquaculture and foreshore elements, in "The Kerryman" on 6<sup>th</sup> June, 2018. The application and supporting documentation were available for inspection at Killorglin and Killarney Garda Stations for a period of four weeks from the date of publication of the notice in the newspaper.

There were seven submissions received during the public consultation period. It is not possible to disaggregate the comments into aquaculture and foreshore elements.

Five submissions consisted of objections to all oyster farming in Castlemaine Harbour on the grounds that the local environment and habitat would be damaged; the natural beauty of the area should be preserved for present and future generations; and aquaculture activities would have a detrimental effect on tourism. A concern about the impact of landowners in the area and their livestock was also referred to in one submission.

An existing licensee in Castlemaine Harbour provided a submission objecting to new applications on the basis of potential damage to the ecosystem in Castlemaine Harbour; the need to preserve wildlife and bird species; current overfishing in the harbour; lack of nutrients in the water to accommodate all potential new licensed sites; and the overall quantity and scale of the new licence applications.

The other submission received was signed by six licence applicants requesting that the Department consider their livelihoods in making a determination, and the potential boost to employment in the area arising from the granting of licences. They requested that applications be processed in a phased manner with the older applications considered in advance of, and separately from, subsequent applications.

## Applicants' response to observations made during the consultation process

The applicants did not provide a response to the submissions received during the consultation period.

#### CRITERIA IN MAKING LICENSING DECISIONS

The Licensing Authority, in considering an application, is required by statute to take account, as appropriate, of the following points and also be satisfied that it is in the public interest to license a person to engage in aquaculture:

#### a) the suitability of the place or waters

The findings of the Appropriate Assessment of aquaculture activities in Castlemaine Harbour found that from a Natura 2000 perspective the risk of significant disturbance from the proposed aquaculture activities cannot be discounted. The proposed increase in the spatial area arising from the new licence applications, including T06/420A, would pose a risk of seston depletion and impact on the carrying capacity of the harbour. New oyster licence applications, including T6/420A, cannot be authorised as it is not possible to measure the magnitude of the impact of individual licences which could adversely affect the integrity of the Natura 2000 sites.

## b) other beneficial uses of the waters concerned

Public access to recreational and other activities can be accommodated by this project.

- c) the particular statutory status of the waters
- (i) Natura 2000

The sites are located within the Castlemaine Harbour SAC (Site Code: 000343) and the Castlemaine Harbour SPA (Site Code: 004029). An Article 6 Appropriate Assessment has been carried out in relation to aquaculture activities in this SAC and SPA. The Appropriate Assessment (AA) found that:

Licensing of the new sites, including T6/420A, for aquaculture in Castlemaine Harbour may result in the following adverse effects:

- interrupting the progress towards achieving the Conservation Objectives of the SPA for those species in long term population decline:
- disrupt those factors that help to maintain the favourable conditions of the SPA (i.e. spatial extent of functional habitat);
- interfere with the distribution and density of SCIs that are the indicators of the favourable condition of the SPA (i.e. caused by displacement);
- cause changes to the vital defining aspects (i.e. undisturbed foraging areas and an absence of obstructions to sight lines) that determine how the site functions as a supporting habitat for water birds);
- reduce the area of key habitats;
- result in disturbance that could affect population size or density or the balance between key species;
- result in habitat fragmentation;
- noise/visual disturbance for all intertidal SCIs and Cormorant; and
- the displacement for all intertidal foraging SCIs except Greenshank and Redshank.

The access routes used in intertidal areas, by virtue of persistent compaction of the sedimentary habitats, are considered disturbing.

The Licensing Authority's Conclusion Statement outlines how it is proposed to determine applications for aquaculture, including T6/420A, in compliance with the EU Birds and Habitats Directives.

(ii) Shellfish Waters

The site is located within Shellfish Designated Waters.

d) the likely effects on the economy of the area

Aquaculture has the potential to provide a range of benefits to the local community.

Fáilte Ireland did not provide observations on the potential impacts on tourism, however concerns have been raised by members of the public in their submissions regarding the potential negative effect on local businesses and tourism caused by the visual impact of aquaculture infrastructure.

- e) the likely ecological effects on wild fisheries, natural habitats, flora and fauna
- No significant issues arose regarding wild fisheries.

The potential ecological impacts of aquaculture activities on natural habitats, flora and fauna are addressed at (c) (i) above.

f) the effect on the environment generally

The potential ecological impacts of aquaculture activities on natural habitats, flora and fauna are addressed at (c) (i) above.

The site is not in an area that is likely to be highly visible to many people.

#### RECOMMENDATION

It is recommended that the Minister:

refuses the granting of the Aquaculture Licence sought.

The reasons for the recommendation are:

The findings of the Appropriate Assessment of aquaculture in the Castlemaine Harbour Natura sites were examined by the Department and its scientific/technical advisors. It was concluded that the risk of significant disturbance from the proposed aquaculture activities cannot be discounted. In addition, the proposed increase in the spatial area arising from new licence applications, including T06/420A, would pose a risk of seston depletion and impact on the carrying capacity of the harbour. Approval of this aquaculture licence is not recommended as it would be in contravention of the EU Birds and Habitats Directives.

#### REASONS FOR DECISION

The Minister for Agriculture, Food and the Marine is required to give public notice of both the licensing determination and the reasons for it. To accommodate this it is proposed to publish the following determination on the Department's website in relation to this site, subject to the Minister approving the above recommendation:

#### "Determination of Aquaculture/Foreshore Licensing application - T06/420A

Patrick T. O'Sullivan and Joseph O'Sullivan have applied for authorisation for the cultivation of Pacific Oysters using bags and trestles at a site, T06/420A (9.98 ha), on the foreshore in Castlemaine Harbour, Co. Kerry.

The Minister for Agriculture, Food and the Marine has determined that it is **not in the public interest** to grant Aquaculture/Foreshore Licences for this site. In making his determination the Minister considered those matters which by virtue of the Fisheries (Amendment) Act 1997, and other relevant legislation, he was required to have regard. Such matters include any submissions and observations received in accordance with the statutory provisions. The following are the reasons and considerations for the Minister's determination to **refuse the licences sought:** -

- a) The site is located within the Castlemaine Harbour Special Area of Conservation (SAC) and Special Protection Area (SPA) Natura 2000 sites. A Natura Appropriate Assessment (AA) was carried out in 2011 in relation to existing aquaculture activity and new applications on hand at that time in the SAC and SPA. Licensing determinations were made in conformity with 'Natura' requirements. Recently, in 2018, a further Article 6 assessment has been carried out in relation to aquaculture applications received subsequent to the completion of the original AA (this includes this site). An Appropriate Assessment Conclusion Statement has been produced in relation to this recent AA (available on the Department's website). This document outlines how the proposed aquaculture activities in Castlemaine Harbour SAC and SPA, including this site, are being managed so as not to significantly or adversely affect the integrity of the SAC and SPA.
- b) Taking account of the recommendations from the Appropriate Assessment process, the proposed aquaculture activities are not consistent with the Conservation Objectives for the SPA and could result in significant disturbances to key bird species and reductions in their density and functional foraging habitat area.
- c) The potential increase in the spatial area arising from new aquaculture activities (including this site) could cause seston depletion and impact negatively on the carrying capacity of Castlemaine Harbour.
- d) The potential risks from licensing the proposed aquaculture activities, including this site, on the integrity of the Natura 2000 sites cannot be discounted."

#### Recommendation to refuse a Foreshore Licence Application (T06/420A)

#### **DECISION SOUGHT**

The Minister's determination is requested please in relation to an application for a Foreshore Licence from Patrick T. O'Sullivan and Joseph O'Sullivan, Cromane Lower, Killorglin, Co. Kerry, for a site in Castlemaine Harbour, Co. Kerry, on which it is proposed to conduct aquaculture.

#### BACKGROUND

Marine aquaculture operations require separate Aquaculture and Foreshore Licences and Ministerial approval is required in respect of this submission (Foreshore Submission) and the submission above (Aquaculture Submission), which refer to the same sites.

The Foreshore Licence allows for the occupation of the particular area of foreshore while the Aquaculture Licence defines the activity that is permitted in this area. The continuing validity of each licence is contingent on the other licence remaining in force.

#### APPLICATION FOR A FORESHORE LICENCE

An application for a Foreshore Licence has been received from the applicants referred to above (in conjunction with an Aquaculture Licence application), relating to the occupation of the foreshore associated with the Aquaculture Licence application (T06/420A), at a site (9.98 ha) in Castlemaine Harbour, Co Kerry.

#### LEGISLATION

Section 3 of the Foreshore Act, 1933 gives power to the Minister to license the use of foreshore if he is of the opinion that it is in the public interest to do so.

#### CONSULTATION AND PUBLIC COMMENT

The application was sent to the Department's technical experts, and was also publicly advertised in a composite public notice covering both aquaculture and foreshore elements.

This application was also sent to the Department of Housing, Planning and Local Government (DHPLG) in accordance with subsection (1B) of Section 3 of the Foreshore Act, 1933, which requires consultation between the Minister for Agriculture, Food and the Marine and the Minister for Housing, Planning and Local Government. Whilst aquaculture legislation requires certain statutory bodies to be notified of an aquaculture application, no other statutory bodies are prescribed consultees under Fisheries related foreshore legislation.

#### Department of Housing, Planning and Local Government (DHPLG)

No submission was received from DHPLG, therefore there are no comments on water quality or from a foreshore perspective.

#### **Technical Consultation**

#### Marine Engineering Division (MED):

The site is located in Castlemaine Harbour, approximately 2.5 km east of Cromane Point, within the Shellfish Designated Waters, SI 268 of 2006 Cromane Co. Kerry, and within Castlemaine Harbour SAC and SPA. The site appears to be located outside the BIM unified Marking Scheme (SUMS).

The site is not in an area that is likely to be highly visible to many people. Population density in the area is low and trestles will only be visible at times of low tide. There are no features of high landscape or scenic value that will be impacted upon.

MED does not recommend licensing this site as the Department's Conclusion Statement, which has been informed by the Appropriate Assessments, has concluded that this new application should not be licensed.

Should the Minister decide to grant a licence for this site, the applicants should be requested to provide details of the proposed navigation markings.

#### Marine Survey Office (MSO):

MSO has no objection to this application from a navigational viewpoint provided the following conditions are complied with:

The applicants are required to apply to the Commissioners of Irish Lights for sanction to establish the following marks: four posts, projecting two meters above sea level at highest astronomical tide, with a topmark of a diagonal St. Andrews cross, painted yellow, and these should be erected at the four most extreme corners of the development.

#### Sea Fisheries Protection Authority (SFPA):

The issuing of Aquaculture and Foreshore Licences in the area identified as T6/420A, for the cultivation of pacific oysters, would have no negative impact on local sea fishing operations.

#### **Public Consultation**

The application was publicly advertised using a composite public notice covering both aquaculture and foreshore elements, in "The Kerryman" on 6th June, 2018. The application and supporting documentation were available for inspection at Killorglin and Killarney Garda Stations for a period of four weeks from the date of publication of the notice in the newspaper.

There were seven submissions received during the public consultation period. It is not possible to disaggregate the comments into aquaculture and foreshore elements.

Five submissions consisted of objections to all oyster farming in Castlemaine Harbour on the grounds that the local environment and habitat would be damaged; the natural beauty of the area should be preserved for present and future generations; and aquaculture activities would have a detrimental effect on tourism. A concern about the impact of landowners in the area and their livestock was also referred to in one submission.

An existing licensee in Castlemaine Harbour provided a submission objecting to new applications on the basis of potential damage to the ecosystem in Castlemaine Harbour; the need to preserve wildlife and bird species; current overfishing in the harbour; lack of nutrients in the water to accommodate all potential new licensed sites; and the overall quantity and scale of the new licence

#### applications.

The other submission received was signed by six licence applicants requesting that the Department consider their livelihoods in making a determination, and the potential boost to employment in the area arising from the granting of licences. They requested that applications be processed in a phased manner with the older applications considered in advance of, and separately from, subsequent applications.

#### Applicants' response to observations made during the consultation process

The applicants did not provide a response to the submissions received during the consultation period.

#### CRITERIA IN MAKING LICENSING DECISIONS

The Minister, in considering an application for a Foreshore Licence, may, if satisfied that it is in the public interest to do so, grant such a licence.

Section 82 of the Fisheries (Amendment) Act, 1997 stipulates that the Minister, in considering an application for a licence under the Foreshore Acts, which is sought in connection with the carrying on of aquaculture pursuant to an Aquaculture Licence, shall have regard to any decision of the licensing authority in relation to the Aquaculture Licence.

#### RECOMMENDATION

It is recommended that the Minister, taking account of the decision on the related aquaculture licence application:

refuses the granting of a Foreshore Licence to Patrick T. O'Sullivan and Joseph O'Sullivan, Cromane Lower, Killorglin, Co. Kerry in respect of a site (ref. T06/420A) located in Castlemaine Harbour, Co. Kerry.

The reason for the recommendation is that, taking account of the recommendations of the Appropriate Assessment, the proposed aquaculture activity at these sites, including T06/420A, is not consistent with the Conservation Objectives for the relevant Natura sites. In particular, the proposed increase in the spatial area arising from the new licence applications, including T06/420A, would pose a risk of seston depletion and impact on the carrying capacity of the harbour. In addition, it is not possible to measure the magnitude of the impact of individual licences, including T06/420A, and how the integrity of the Natura 2000 sites might be adversely affected.

Thus, the licensing of aquaculture activity at these sites, including T06/420A, would be in contravention of Article 6(3) of the Habitats Directive.

#### Related submissions

There are no related submissions.

#### Comments

OShea, Nicole - 13/09/2018 16:09

Recommended to refuse an Aquaculture and Foreshore Licence for one site (Ref: T06/420A)

#### Farrell, Brendan - 14/09/2018 10:05

Submission in respect of Licence application T06/420A with a recommendation that a licence should not be granted for the reasons outlined.

#### Quinlan, John - 17/09/2018 10:46

Refusal is recommended in this case please.

#### Beamish, Cecil - 17/09/2018 12:32

Recommended that the Minister determines that the application for Aquaculture and Foreshore Licences be refused for the reasons set out in the submission.

#### Smith, Ann - 17/09/2018 12:43

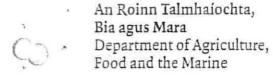
Approved for submission to Minister. 17/09/2018

## User details

INVOLVED: McDonald, Bernie

READ RECEIPT: McDonald, Bernie

OShea, Nicole Farrell, Brendan Quinlan, John Beamish, Cecil Sub Sec Gens Office eSub Ministers Office BTSSP-SC OShea, Nicole Farrell, Brendan Quinlan, John Beamish, Cecil Smith, Ann Lennox, Graham







# sent by registered post

Patrick T. O'Sullivan & Joseph O'Sullivan Cromane Lower Killorglin Co. Kerry

Ref: T06/379A, T06/420A and T06/442A

19th September 2018

FISHERIES (AMENDMENT) ACT, 1997 (NO.23)
NOTICE OF MINISTERIAL DECISION TO REFUSE TO GRANT AN AQUACULTURE LICENCE AND FORESHORE LICENCE.

Dear Sirs.

I wish to inform you that the Minister For Agriculture, Food and the Marine has refused your application for Aquaculture Licences and Foreshore Licences, for the cultivation of Pacific Oysters using bags and trestles on sites no. T06/379A, T06/420A and T06/442A (see attached information note). I enclose a copy of the public notice of the decision which the Department has arranged to have published in "The Kerryman".

Any person aggrieved by the decision may, in accordance with Section 41 of the Fisheries (Amendment) Act 1997, appeal against it in writing to the Aquaculture Licences Appeals Board. This appeal must be lodged within one month beginning on the date of the publication of the decision.

In addition, a person may question the validity of the Foreshore Lisence determination by way of an application for judicial review, under Order 84 of the Rules of the Superior Court (SI No. 15 of 1986). Practical information on the review mechanism can be obtained from the Citizens Information Board at: http://www.citizensinformation.ie/

Yours sincerely,

Bernie McDonald

Berne W. Dould

Aquaculture and Foreshore Management Division

# S.12 (3) OF THE FISHERIES (AMENDMENT) ACT, 1997(NO.23) INFORMATION NOTE TO APPLICANT FOR THE PURPOSE OF REGULATION 18 OF THE AQUACULTURE (LICENCE APPLICATION) REGULATIONS 1998

REFERENCE NO: T06/420A

APPLICANT: Patrick T. O'Sullivan & Joseph O'Sullivan

AQUACULTURE TO WHICH

DECISION RELATES: Cultivation of Pacific Oysters using bags and trestles

on site T06/420A on the foreshore in Castlemaine

Harbour, Co Kerry.

NATURE OF DECISION: Refusal of Licence.

DATE OF DECISION: 18<sup>th</sup> September 2018

REASON FOR REFUSAL:

The Minister for Agriculture, Food and the Marine has determined that it is not in the public interest to grant Aquaculture/Foreshore Licences for this site. In making his determination the Minister considered those matters which by virtue of the Fisheries (Amendment) Act 1997, and other relevant legislation, he was required to have regard. Such matters include any submissions and observations received in accordance with the statutory provisions. The following are the reasons and considerations for the Minister's determination to refuse the licences sought: -


- a) The site is located within the Castlemaine Harbour Special Area of Conservation (SAC) and Special Protection Area (SPA) Natura 2000 sites. A Natura Appropriate Assessment (AA) was carried out in 2011 in relation to existing aquaculture activity and new applications on hand at that time in the SAC and SPA. Licensing determinations were made in conformity with 'Natura' requirements. Recently, in 2018, a further Article 6 assessment has been carried out in relation to aquaculture applications received subsequent to the completion of the original AA (this includes this site). An Appropriate Assessment Conclusion Statement has been produced in relation to this recent AA (available on the Department's website). This document outlines how the proposed aquaculture activities in Castlemaine Harbour SAC and SPA, including this site, are being managed so as not to significantly or adversely affect the integrity of the SAC and SPA.
- b) Taking account of the recommendations from the Appropriate Assessment process, the proposed aquaculture activities are not consistent with the Conservation Objectives for the SPA and could result in significant disturbances to key bird species and reductions in their density and functional foraging habitat area.
- c) The potential increase in the spatial area arising from new aquaculture activities (including this site) could cause seston depletion and impact negatively on the carrying capacity of Castlemaine Harbour.
- d) The potential risks from licensing the proposed aquaculture activities, including this site, on the integrity of the Natura 2000 sites cannot be discounted."

## To be inserted in "The Kerryman"

FISHERIES (AMENDMENT) ACT, 1997 (NO. 23) FORESHORE ACT, 1933 (NO. 12) NOTICE OF REFUSAL TO GRANT AQUACULTURE AND FORESHORE LICENCES.

The Minister for Agriculture, Food and the Marine has refused to grant Aquaculture and Foreshore Licences to:

Site Ref.	Applicant	Location	Species & Cultivation
	ASSESSED TO		E By Br
T06/379A	Patrick T. O'Sullivan/ Jospeh O'Sullivan	Castlemaine Harbour	Pacific Oysters – Bag & Trestle
BL 18			
			The state of
3.071			A MARIN
	Section Francisco		N ASSET
	Management of the second		
	Established to the		Name of
	10.70		A DV CONT
			(Cheeren
T06/420A	Patrick T. O'Sullivan/ Jospeh O'Sullivan	Castlemaine Harbour	Pacific Oysters – Bag & Trestle
Dat U	45 45		TO THE REAL PROPERTY.



The reasons for this decision are set out on the Department's website at:

https://www.agriculture.gov.ie/seafood/aquacultureforeshoremanagement/aquaculturelicensing/aquaculturelicencedecisions/kerry/

An appeal against the Aquaculture Licence decision may be made in writing, within one month of the date of its publication, to THE AQUACULTURE LICENCES APPEALS BOARD, Kilminchy Court, Portlaoise, Co. Laois, by completing the Notice of Appeal Application Form available from the Board, phone 057 86 31912, e-mail <a href="mailto:info@alab.ie">info@alab.ie</a> or website at <a href="http://www.alab.ie/">http://www.alab.ie/</a>

A person may question the validity of the Foreshore Licence determination by way of an application for judicial review, under Order 84 of the Rules of the Superior Court (SI No. 15 of 1986). Practical information on the review mechanism can be obtained from the Citizens Information Board at: <a href="http://www.citizensinformation.ie/">http://www.citizensinformation.ie/</a>